# Berrien County Trail Talk

### **Marcy Hamilton**

Southwest Michigan Planning Commission Friends of Berrien County Trails





# **Trail Facilities**

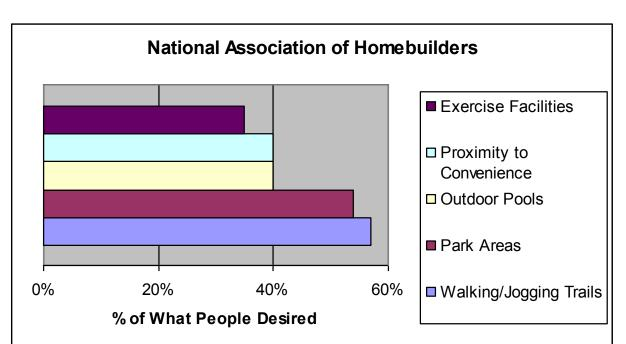
- Shared Use Paths
- Paved Shoulders/Bike Lanes/Sharrows
- U.S. Bike Routes
- Water Trails (canoe/kayak)
- Trails in Parks (hiking, cross country skiing, fat tire mountain biking)



### Why Invest in Trails?

- Retains and Attracts Businesses and Residents
- Increases Real Estate Values
- Promotes Tourism
- Increases Tax Revenue
- Encourages Physical Activity (health)
- Improves <u>Safety</u>
- Reduces Environmental Impact

In most metro areas studied, every onepoint increase in the 100-point Walk Score scale is associated with an increase in home value of \$500 - \$3,000.





### **Trails - Safety and Equity**

County	Total Households with No Vehicles		
Berrien	5,406		
Cass	900		
Van Buren	1,650		
TOTAL	7,956		

County	Average number of pedestrian crashes per year	Average number of bicycle crashes per year	Average number of nonmotorized crashes that resulted in a fatality	Average number of nonmotorized crashes that resulted in a serious injury
Berrien	30.6	20.2	4.4	9.4
Cass	6.2	3.8	2.0	1.6
Van Buren	12.8	6.6	1.8	5.0

#### Source: Michigan Traffic Crash Facts, 2015-2019

### On and Off Road Trails in SW Michigan

County	Off-Road Facilities (miles) 2019	Change in Off- Road Facilities (miles) 2011 to 2019	On-Road Facilities (miles) 2019	Change in On- Road Facilities (miles) 2011 to 2019
Berrien	22	+10	90	+14
Cass	2	+1.9	54	+16
Van Buren	48	+6	47	+20
TOTAL	72	+18	191	+50









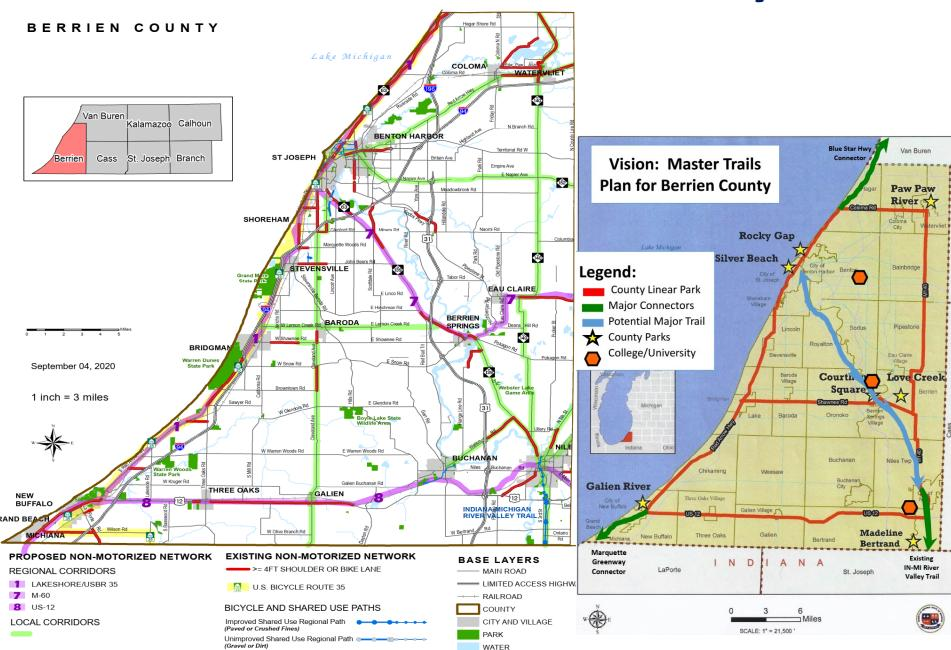
### **Major Existing Trail Systems**

- Red Arrow Linear Park (Union Pier/Harbert)
- IN MI River Valley Trail (Niles to Mishawaka)
- McCoy Creek Trail (Buchanan)
- Harbor Shores Trail (Benton Harbor)
- John and Dede Howard Recreational Trail (St. Joseph)
- Paw Paw Lake (Watervliet/Coloma)





### **Priorities – Berrien County**



Local Shared Use Path

#### **Major Trail Projects**

- Marquette
  Greenway
- Red Arrow Linear
  Park (US12 –
  Bridgman)
  - IN MI RVT expansion/Lake Chapin Bridge
  - McCoy Creek expansion
- Ox Creek Trail
- Hickory Creek Trail
- M-63 Pathway

### Water Trails


- Lake Michigan Water Trail (Berrien and Van Buren)
- St. Joseph River (Berrien)
- Dowagiac River (Cass and Berrien)
- Paw Paw River (Van Buren and Berrien)
- Galien River (Berrien)
- Hickory Creek (Berrien)

Welcome to Arthur Dodd Memorial Park, a stop on the Dowagiac River Water Trail.

At this park, a meander was restored to provide better habitat. This project was led by the Partnership for MEANDRS.

Tips for an Enjoyable and Safe Trip: . Check flow conditions on the USGS website. https://waterdata.usgg.gov/nwis . Know your limits. Check the weather forecast. . Always wear a life jacket. . Never litter. Always pack out trash. . Respect private property. Only use public lands and access points. . Be considerate to others on the water. . Stay a respectful distance from fishermen.

For more information on Water Trails visit www.michiganwatertrails.org



The river is lined with trees and wetlands and offers fantastic views of wildlife such as blue heron, turtles, hawks, deer and more!







### **Friends of Berrien County Trails**

- Michigan registered 501(c)(3) non-profit
- Support the construction and maintenance of trails (pedestrian, bicycle and waterway) within Berrien County and connecting to adjacent counties
- Encourage trail use
- Core Values Improve Safety, Connect Communities, Improve Health & Wellness, Support Economic Development, Build World Class Trails
- <u>www.BerrienTrails.org</u>





# Berrien County Trails Master Plan

 To promote trail connectivity, alternative transportation, safety for all users, recreational opportunities and economic development.

 Engage the entire County, local governments, community groups, and citizens in developing a robust trails master plan that will connect cities, villages, townships, parks and major destinations.



### **Support for Berrien County Trails Master Plan**

Chikaming Township City of Bridgman City of Coloma City of New Buffalo City of St. Joseph Hagar Township Lake Charter Township Lincoln Township New Buffalo Township Niles Charter Township **Royalton Township** St. Joseph Charter Township Village of Berrien Springs Village of Grand Beach Village of Stevensville Village of Three Oaks Watervliet Charter Township


Spectrum Lakeland Berrien Community Foundation Whirlpool



# **Plan Progress**

- Hired Consultant
- Kickoff Meeting December 2021
- Data Collection (need municipal data)
- Next Steps Public Engagement (survey, stakeholder interviews, community meetings, etc.)
- Next Steering Committee Meeting – March 2022
- Complete Plan Summer 2022
- Support Resolutions from County & Each Municipality

### **Berrien County Trails** Master Plan



### **Questions/Discussion**